

DATUM 190.00m DATUM 190.00m



Copyright © 2017

Offington Land Surveys Ltd 29 Offington Drive, Worthing West Sussex, BN14 9PW Tel/fax 01903 267883 surveyors@offington.com

XXX

15410617 Elevations

XXX Client

Checked by

21/06/2017 - 22/06/2017 Survey Date(s): Surveyor Drafted by ST JW ST

STANDARD REFERENCE

Survey translated to ODN & OSGB36(15) by non-scaled best fit to GNSS RTK of controls (GNSS accuracy +/- 50mm rmse).

ABBREVIATIONS

Render Rainwater Pipe Soil & Vent Pipe Waste Pipe

For elevation and section line see 15410617 Site Plan

SCALE

1:100 A3 Landscape 1 of 7 Plot Scale: Sheet Size:

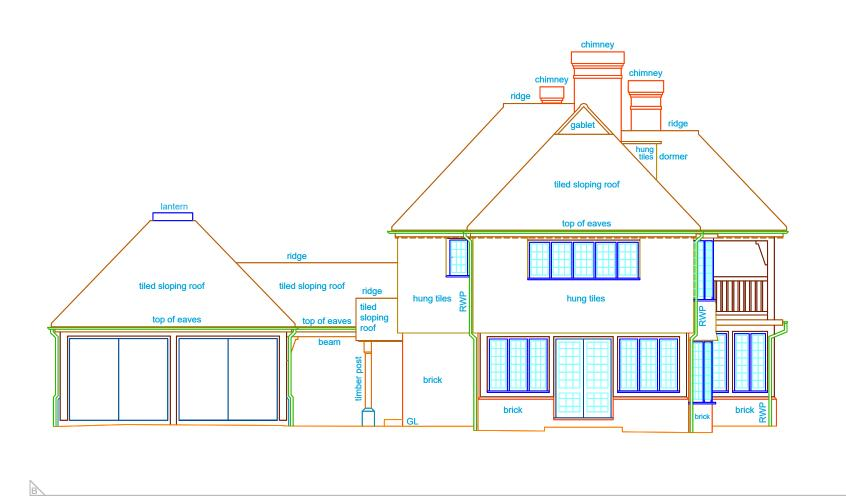
If printing a PDF version, to retain scale please ensure print options are selected for 100% original size / no scaling / no shrink to fit, as appropriate.



SCALE BAR

VERSION HISTORY

27/06/2017 Original Version





Copyright © 2017

Offington Land Surveys Ltd 29 Offington Drive, Worthing West Sussex, BN14 9PW Tel/fax 01903 267883 surveyors@offington.com XXX

Client

Survey Date(s):

Surveyor Drafted by

Checked by

15410617 Elevations

ST JW ST

21/06/2017 - 22/06/2017

XXX

Datum Used

Survey translated to ODN & OSGB36(15) by non-scaled best fit to GNSS RTK of controls (GNSS accuracy +/- 50mm rmse).

ABBREVIATIONS

GL Ground Level
ren. Render
RWP Rainwater Pipe
SVP Soil & Vent Pipe
WP Waste Pipe

STANDARD REFERENCE

For elevation and section line see 15410617 Site Plan

SCALE

Plot Scale: 1:100 Sheet Size: A3 Landscape Sheet: 2 of 7

If printing a PDF version, to retain scale please ensure print options are selected for 100% original size / no scaling / no shrink to fit, as appropriate.



SCALE BAR

VERSION HISTORY





Copyright © 2017

Offington Land Surveys Ltd 29 Offington Drive, Worthing West Sussex, BN14 9PW Tel/fax 01903 267883 surveyors@offington.com Job XXXX XXXX XXXX XXXX

Drawing No. XXXXXXXX Elevations

Client XXXX

Survey Date(s): --/--/Surveyor ST
Drafted by JW
Checked by ST

STANDARD REFERENCE

Survey translated to ODN & OSGB36(15) by non-scaled best fit to GNSS RTK of controls (GNSS accuracy +/- 50mm rmse).

ABBREVIATIONS

ren. Render
RWP Rainwater Pipe
SVP Soil & Vent Pipe
WP Waste Pipe

For elevation and section line see XXXXXXXX Site Plan

SCALE

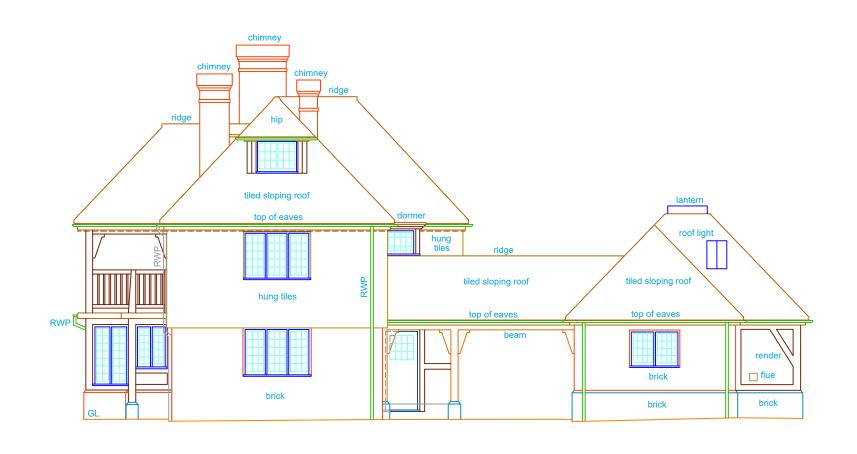
Plot Scale: 1:100 Sheet Size: A3 Landscape Sheet: 1 of 1

If printing a PDF version, to retain scale please ensure print options are selected for 100% original size / no scaling / no shrink to fit, as appropriate.



VERSION HISTORY

Version Date Description
1.0 --/--- Original Version





Copyright © 2017

Offington Land Surveys Ltd 29 Offington Drive, Worthing West Sussex, BN14 9PW Tel/fax 01903 267883 surveyors@offington.com b XXX

Client

Survey Date(s):

Surveyor Drafted by

Checked by

15410617 Elevations

ST JW ST

21/06/2017 - 22/06/2017

XXX

STANDARD REFERENCE

Datum Used Newlyn

Survey translated to ODN & OSGB36(15) by non-scaled best fit to GNSS RTK of controls (GNSS accuracy +/- 50mm rmse).

ABBREVIATIONS

GL Ground Level
ren. Render
RWP Rainwater Pipe
SVP Soil & Vent Pipe
WP Waste Pipe

For elevation and section line see 15410617 Site Plan

SCALE

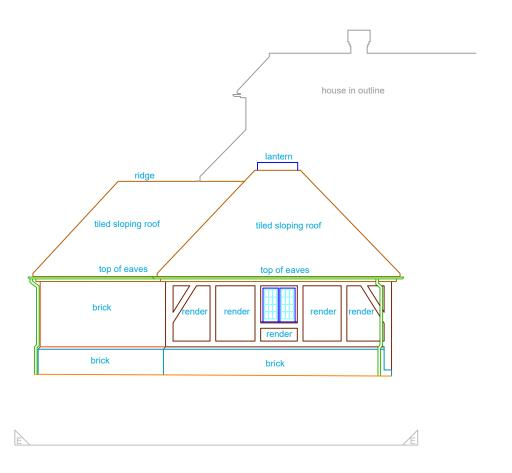
Plot Scale: 1:100 Sheet Size: A3 Landscape Sheet: 4 of 7

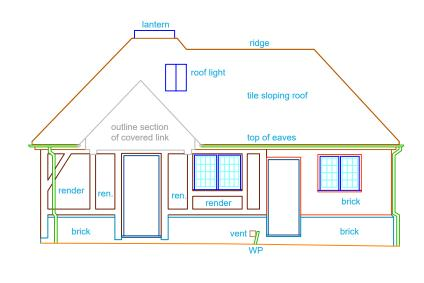
If printing a PDF version, to retain scale please ensure print options are selected for 100% original size / no scaling / no shrink to fit, as appropriate.



SCALE BAR

VERSION HISTORY







Copyright © 2017

Offington Land Surveys Ltd 29 Offington Drive, Worthing West Sussex, BN14 9PW Tel/fax 01903 267883 surveyors@offington.com bb XXX

Survey Date(s):

Surveyor Drafted by

Checked by

STANDARD REFERENCE

15410617 Elevations

JW ST

21/06/2017 - 22/06/2017

XXX

Survey translated to ODN & OSGB36(15) by non-scaled best fit to GNSS RTK of controls (GNSS accuracy +/- 50mm rmse).

ABBREVIATIONS

ren. Render
RWP Rainwater Pipe
SVP Soil & Vent Pipe
WP Waste Pipe

For elevation and section line see 15410617 Site Plan

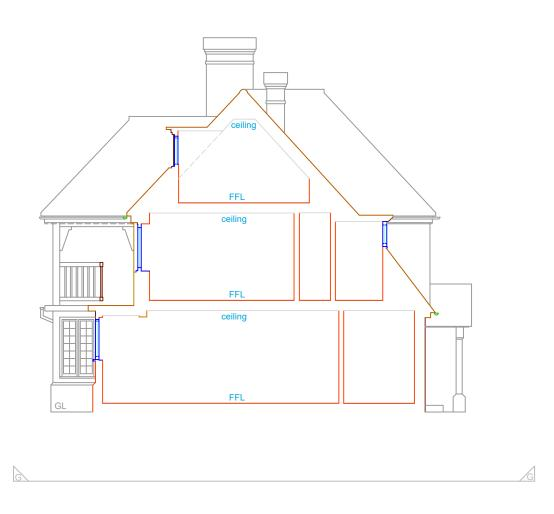
SCALE

Plot Scale: 1:100 Sheet Size: A3 Landscape Sheet: 5 of 7

If printing a PDF version, to retain scale please ensure print options are selected for 100% original size / no scaling / no shrink to fit, as appropriate.



VERSION HISTORY





Copyright © 2017

Offington Land Surveys Ltd 29 Offington Drive, Worthing West Sussex, BN14 9PW Tel/fax 01903 267883 surveyors@offington.com XXX

awing No. 15410617 Elevations

Client XXX

Survey Date(s): 21/06/2017 - 22/06/2017 Surveyor ST

Surveyor ST
Drafted by JW
Checked by ST

STANDARD REFERENCE

Survey translated to ODN & OSGB36(15) by non-scaled best fit to GNSS RTK of controls (GNSS accuracy +/- 50mm rmse).

ABBREVIATIONS

FL Finished Floor Level
L Ground Level
n. Render
WP Rainwater Pipe
VP Soil & Vent Pipe
P Waste Pipe

For elevation and section line see 15410617 Site Plan

SCALE

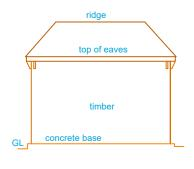
Plot Scale: 1:100 Sheet Size: A3 Landscape Sheet: 6 of 7

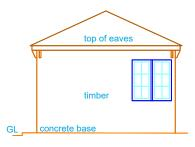
If printing a PDF version, to retain scale please ensure print options are selected for 100% original size / no scaling / no shrink to fit, as appropriate.

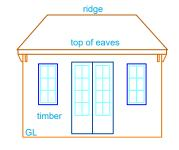


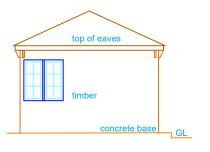
SCALE BAR


VERSION HISTORY

















DATUM 190.00m

Copyright © 2017

Offington Land Surveys Ltd 29 Offington Drive, Worthing West Sussex, BN14 9PW Tel/fax 01903 267883 surveyors@offington.com b XXX

Client

Survey Date(s):

Surveyor Drafted by

Checked by

15410617 Elevations

ST JW ST

21/06/2017 - 22/06/2017

XXX

STANDARD REFERENCE

Survey translated to ODN & OSGB36(15) by non-scaled best fit to GNSS RTK of controls (GNSS accuracy +/- 50mm rmse).

ABBREVIATIONS

GL Ground Level
ren. Render
RWP Rainwater Pipe
SVP Soil & Vent Pipe
WP Waste Pipe

For elevation and section line see 15410617 Site Plan

SCALE

Plot Scale: 1:100 Sheet Size: A3 Landscape Sheet: 7 of 7

If printing a PDF version, to retain scale please ensure print options are selected for 100% original size / no scaling / no shrink to fit, as appropriate.



SCALE BAR

VERSION HISTORY